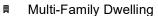


### **Town of Craftsbury, VT Solar Energy Potential Map**

03/15/2019



- Single Family Home
- Commercial Building;
- Other Structure
- Farm
- Cutural
- School
- **Government Building**
- Health Clinic
- House of Worship
- Industrial Building
- Lodging
- Public Gathering Place
- Streams
- Major electric transmission line
- State Highway
- Paved Town Road
- --- Unpaved Town Road
- ==== Unpaved Private Road
- ==== dw arc
  - 20' Interval Elevation Contours
- Preferred Solar Sites (19 Acres)

#### **Prime Solar in Preferred Sites**

No Constraint (3.1 Acres)

Possible Constraint (6.5 Acres)

Lakes, Ponds & RiversPonds

Parcel Boundaries - 2015

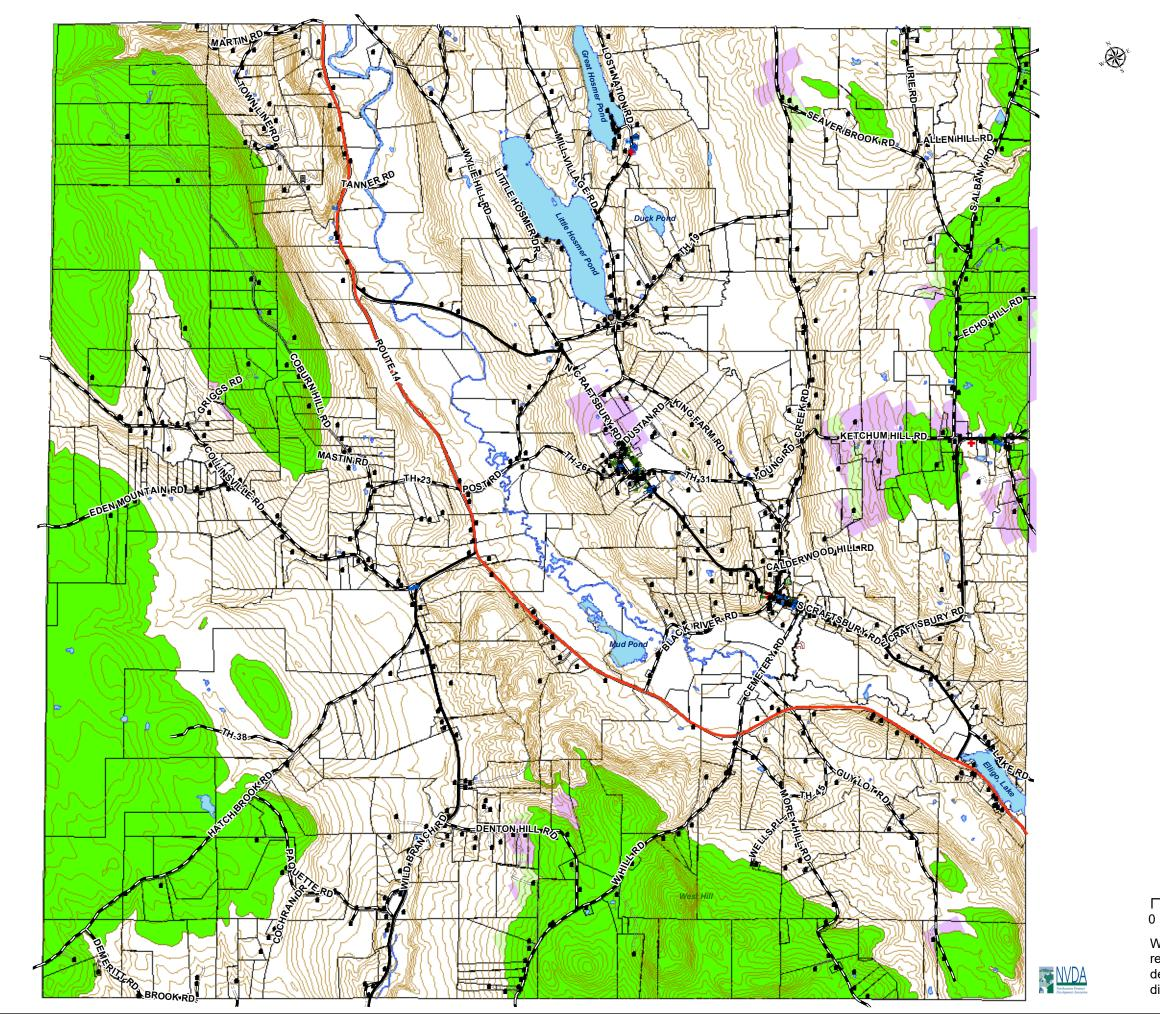
### **Prime Solar Potential**

No Constraint

Possible Constraint

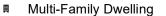
2 Miles

Warning- This Data is for planning purposes only and does not replace a survey and/or engineering study. Because this map is developed from various scale sources, there may be some discrepancies between data layers.



# Town of Craftsbury, VT Wind Energy Potential Map

03/15/2019

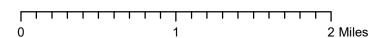


- Single Family Home
- Commercial Building;
- Other Structure
- ள் Farm
- \* Cutural
- School
- Government Building
- + Health Clinic
- # House of Worship
- Industrial Building
- Lodging
- Public Gathering Place
- Streams
- Major electric transmission line
- State Highway
- Paved Town Road
- ── Unpaved Town Road
- ==== Unpaved Private Road
  - 20' Interval Elevation Contours
- Lakes, Ponds & RiversPonds
- Parcel Boundarie 2015
- Elevations Over 1300'

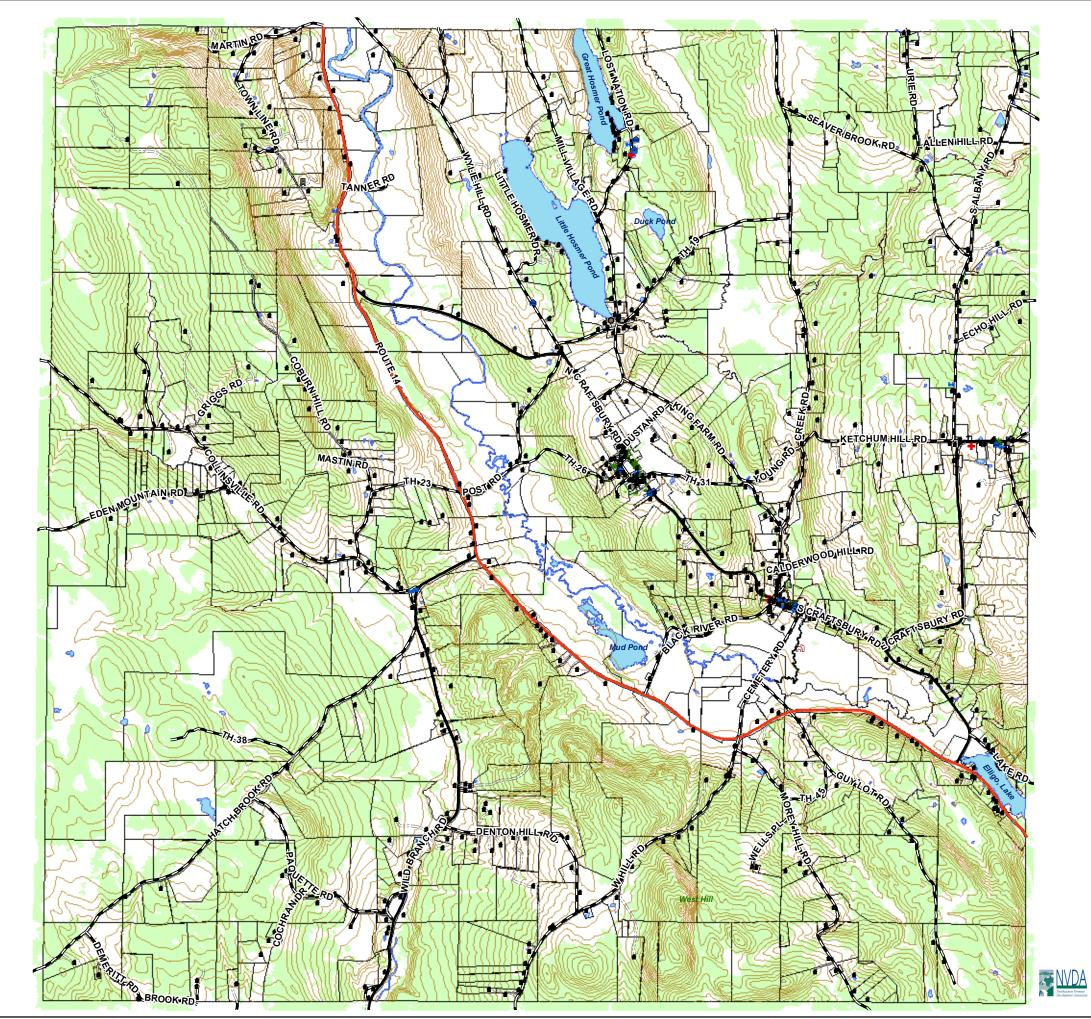
### **Prime Wind Generation**

No Constraint

Possible Constraint

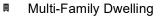


Warning- This Data is for planning purposes only and does not replace a survey and/or engineering study. Because this map is developed from various scale sources, there may be some discrepancies between data layers.

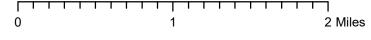


## Town of Craftsbury, VT **Woody Biomass Resource Map**

03/15/2019



- Single Family Home
- Commercial Building;
- Other Structure
- Farm
- \* Cutural
- School
- Government Building
- Health Clinic
- House of Worship
- Industrial Building
- Lodging
- Public Gathering Place
- Streams
- Major electric transmission line
- State Highway
- Paved Town Road
- --- Unpaved Town Road
- ==== Unpaved Private Road
  - 20' Interval Elevation Contours
- Lakes, Ponds & RiversPonds
- Parcel Boundarie 2015
- Woody Biomass Resource Areas



Warning- This Data is for planning purposes only and does not replace a survey and/or engineering study. Because this map is developed from various scale sources, there may be some discrepancies between data layers.

